Available Industrial Site 300,000 SF Pad Site (Certified) 45.20 Acres

LOCATION

Address:	Oconee Industry & Technology Park
City:	Westminster
State:	SC
Zip Code:	29693
County:	Oconee
Tax Map ID:	

SALES / LEASE INFORMATION

Sale: Minimum Price per Acre:	\$48,000
Maximum Price per Acre:	
Lease:	No
Subdividable:	No

PROPERTY INFORMATION

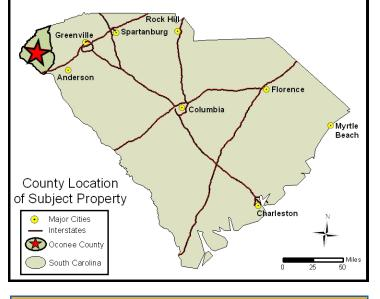
Site
45.20 acres
45.20 Acres
45.20 Acres
Yes
Industrial; Park Covenants on file
Agriculture, Residential, Commerc
Industrial Park Under Developmen
830.00
890.00
Loam

TRANSPORTATION ACCESSIBILITY

I-85 Greer None	18.0 miles 64.0 miles
58.3 Miles	
14.0 Miles	
	Greer None 58.3 Miles

COMMENTS

There is a 300,000 SF building pad graded on the site; Park Coordinates, Oconee Industry & Technology Park @ 34.69924, -83.050804. This site is within a Foreign Trade Zone eligible area. For more info, please contact our office aqt 864-638-4210.



UTILITIES & SERVICE

Water Service Provider: Water Main Diameter: Distance to Water Line: Comments:	City of Walhalla 8 inches On-site
Sewer Service Provider: Sewer Main Diameter: Sewer Type (Force/Gravity): Distance to Sewer Line: Comments:	City of Walhalla 10 inches Gravity On-site
Natural Gas Provider: Natural Gas Line Diameter: Natural Gas Proximity: Comments:	Fort Hill Natural Gas inches <1 mile from park Extension of gas can be coordinate w/construction
Primary Electricity Provider: Alt. Electricity Provider: Comments:	Blue Ridge Electric Cooperative Site is served by a 28MVA substation inside park
Telecom Available: Fiber Optics Available: Cable Available:	Yes Yes Yes
Fire Department: Distance to Fire Dept: Fire Dept's ISO Rating:	Walhalla Fire Department 5.20 miles 5

Property ID: S044O

No warranty or representation, expressed or implied, is made regarding the accuracy of this data, and same is subject to omissions, errors, and changes. This report is in accordance with the terms and agreements of the InfoMentum License Agreement. This information was compiled by the SC Dept. of Commerce, the SC Appalachian Council of Governments and the Oconee County Economic Development Commission.

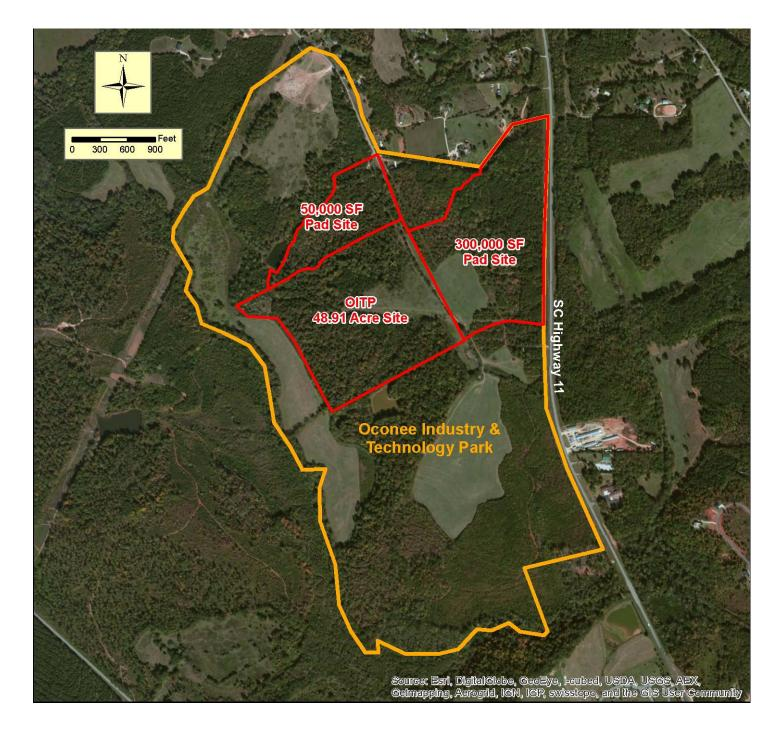
Last Update: 04/25/14

Oconee Economic Alliance South Carolina

Available Industrial Site 300,000 SF Pad Site (Certified) 45.20 Acres



AERIAL IMAGE



Basemap: Various sources / Compiled by ESRI

Property ID: S044O

Last Update: 04/25/14

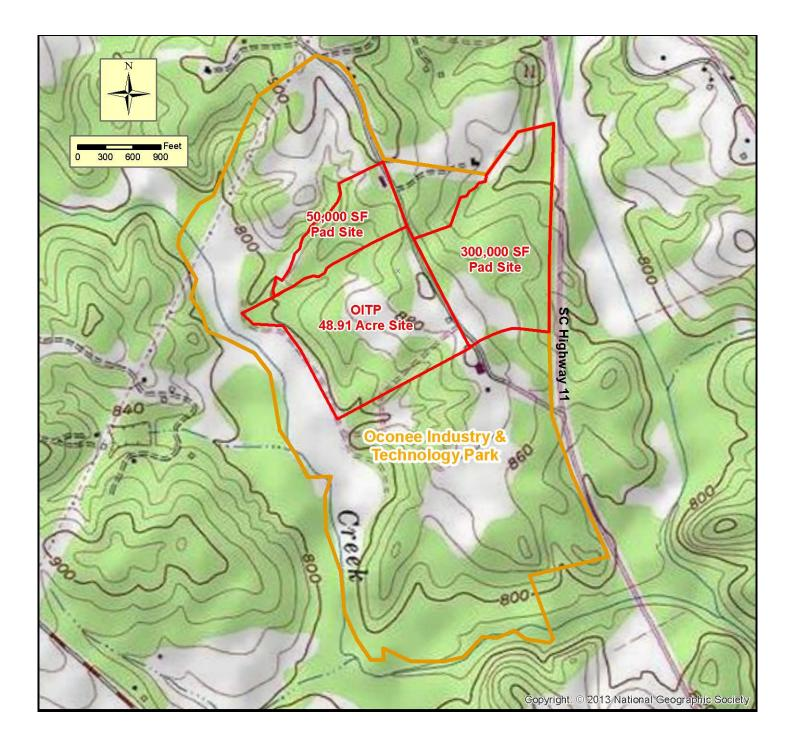
No warranty or representation, expressed or implied, is made regarding the accuracy of this data, and same is subject to omissions, errors, and changes. This report is in accordance with the terms and agreements of the InfoMentum License Agreement. This information was compiled by the SC Dept. of Commerce, the SC Appalachian Council of Governments and the Oconee County Economic Development Commission.

Oconee Economic Alliance / 528 Bypass 123, Suite G; Seneca, SC 29678 U.S.A. / (864) 638-4210

Available Industrial Site 300,000 SF Pad Site (Certified) 45.20 Acres



TOPOGRAPHY



Basemap: Oconee Co. Economic Development Comm.

Contour Interval:

Property ID: S044O

Last Update: 04/25/14

No warranty or representation, expressed or implied, is made regarding the accuracy of this data, and same is subject to omissions, errors, and changes. This report is in accordance with the terms and agreements of the InfoMentum License Agreement. This information was compiled by the SC Dept. of Commerce, the SC Appalachian Council of Governments and the Oconee Economic Alliance.